

ASX ANNOUNCEMENT

ASX: DEV | ACN: 009 799 553



Investor Presentation June 2020

DevEx Resources Limited (**ASX: DEV or "the Company"**) is pleased to announce its Investor Presentation for June 2020.

The updated presentation introduces the Company's recently announced Julimar Complex Applications in Western Australia, where DevEx has secured a strategic position within this emerging exploration hot spot.

Other highlights include recent encouraging exploration results at the Basin Creek Project, NSW. Together with the Junee Project, DevEx is now rapidly advancing towards priority drill targets in the world-class Lachlan Fold Belt region.

This announcement has been authorised for release by the Board.

Brendan Bradley Managing Director

For further information, please contact:

Brendan Bradley, Managing Director DevEx Resources Limited Telephone +61 8 9322 3990 For media inquiries, please contact:

Nicholas Read Read Corporate Telephone: +61 8 9388 1474

www.devexresources.com.au

T: +61 (0) 8 9322 3990 F: +61 (0) 8 9322 5800 E: info@devexresources.com.au DevEx Resources Limited Level 2, 1292 Hay Street, West Perth WA 6005, Australia GPO Box 2890, Perth WA 6001

POSITIONED FOR DISCOVERY IN AUSTRALIA'S EXPLORATION HOT-SPOTS

Investor Presentation

JUNE 2020

ASX : DEV





Important Information

□ Forward Looking Statements

This Presentation may include statements that could be deemed "forward-looking statements". Although the Company believes the expectations expressed in such forward-looking statements are based on reasonable assumptions, such statements are not guarantees of future performance and actual results or developments may differ materially from those expected in the forward-looking statements or not take place at all.

No offer to sell or invitation to buy

This Presentation is not, and should not be considered to, constitute any offer to sell, or solicitation of an offer to buy, any securities in DevEx Resources Limited, and no part of this Presentation forms the basis of any contract or commitment whatsoever with any person. DevEx Resources Limited does not accept any liability to any person in relation to the distribution or possession of this Presentation from or in any jurisdiction.

Disclaimer

Whilst care has been exercised in preparing and presenting this Presentation, to the maximum extent permitted by law, DevEx Resources Limited and its representatives:

- make no representation, warranty or undertaking, express or implied, as to the adequacy, accuracy, completeness or reasonableness of this Presentation;
- accept no responsibility or liability as to the adequacy, accuracy, completeness or reasonableness of this Presentation; and
- accept no responsibility for any errors or omissions from this Presentation.

Competent Person Statement

The information in this Presentation that relates to Exploration Results for the Basin Creek Project are extracted from the ASX announcement titled "Extensive zone of gold in rockchips identified at the Basin Creek Copper-Gold Project, NSW" released on 14th April 2020 and "More strong gold rock chip results over a +4km strike length at the Basin Creek Copper-Gold Project, NSW" released on 6th May 2020, all of which are available on <u>www.devexresources.com.au</u>.

The information in this Presentation that relates to Exploration Results for the Junee Project are extracted from the ASX announcement titled "Geophysics upgrades priority drill targets at Junee Copper-Gold Project, NSW, as new drill programme commences" released on 3rd March 2020, "New copper and gold mineralisation supports potential for large-scale porphyry system at Junee, NSW" released on 11th September 2019 and "DevEx Further Expands Potential of Junee Copper-Gold Project, NSW with Identification of Additional Porphyry Targets" released on the 5th March 2019 and "Porphyry Copper-Gold Targets Identified at Junee Project, Lachlan Fold Belt, NSW" released on the 24th January 2018, all of which are available on <u>www.devexresources.com.au</u>.

The information in this Presentation that relates to Exploration Results for the Julimar Applications are extracted from the ASX announcement titled "DevEx applies for exploration licences in new Julimar Nickel-Copper-PGE region, WA" released on 20th April 2020 and "DevEx expands position in Julimar Nickel-Copper-PGE region with strategic farm-in agreement" released on 1st June 2020, all of which are available on <u>www.devexresources.com.au</u>.

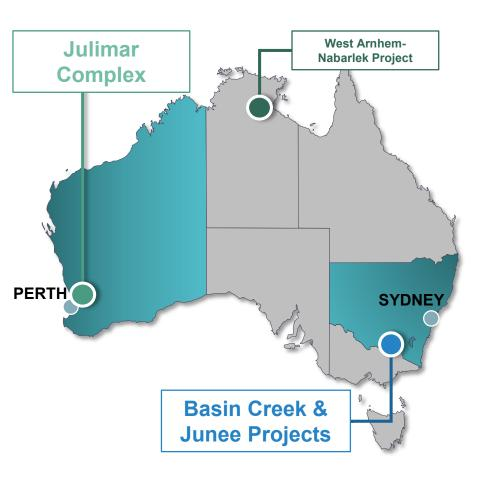
The information in this Presentation that relates to Exploration Results for the West Arnhem-Nabarlek Project are extracted from the ASX announcement titled "Technical review recognises strong similarities between U40 prospect and the Coronation Hill U-Au-PGE deposit" released on 9th May 2019 which is available on <u>www.devexresources.com.au</u>.

The Company confirms that it is not aware of any new information or data that materially affects the information included in the relevant original market announcement.

Exploration by Other Explorers

This Presentation contains information sourced from the reports of Other Explorers. References to the original reports are provided as footnotes where the information is cited in this Presentation. The Company does not vouch for the accuracy of these reports. The Company has taken the decision to include this information as it is in the public domain and has assessed it to be of relevance to shareholders and investors.

Highly prospective ground in Australia's exploration hot-spots



C Lachlan Fold Belt, NSW (100% owned)

- New wave of explorers hunting for the next Cadia-Ridgeway (Newcrest Mining) and Northparkes (China Molybdenum Co Ltd), sparking significant interest in the region.
- DevEx has built a large +600km² ground holding.
- Rapidly advancing to drilling in Q3 2020.

Julimar Intrusive Complex, WA (100% owned)

- New palladium-nickel discovery by Chalice Gold Mines has demonstrated enormous potential for the region.
- DevEx has secured strategic ground with potential to host similar Ni-Cu-PGE intrusions.
- Exploration underway at the Sovereign Ni-Cu-PGE Project following new earn-in agreement.

Leveraged for Discovery Success

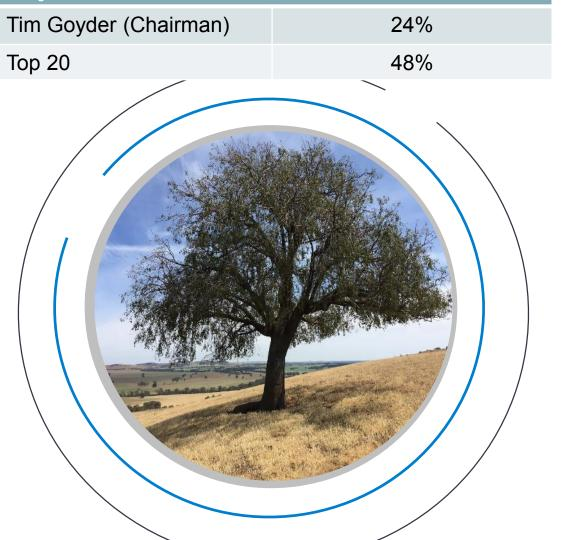
- Capability for dual exploration focus in NSW and WA.
- An aggressive explorer positioned amongst major explorers upside potential with market cap of just \$22M.
- Highly motivated team Chairman Tim Goyder is the largest Shareholder (24%).
- Well placed to benefit from an improving uranium price with the West Arnhem-Nabarlek Uranium Project, NT.

Corporate Overview

Capital Structure					
Shares	190.4M				
Fully diluted	205.3M				
Options	14.9M				
Market Cap	\$21.9M (at 12c)				
Cash*	\$2.8M				
Assets	PhosEnergy Limited (8.8%): 5.1M Shares				
Board & Management					
Tim Goyder	Chairman				
Brendan Bradley	Managing Director				
Bryn Jones	Non Exec. Director				
Richard Hacker	Non Exec. Director				
Kym Verheyen	Company Secretary				

*As at 31st March 2020. Amounts and numbers have been rounded.

Major Shareholders



Led by a proven team – invested and highly motivated



Tim Goyder **CHAIRMAN**

- Mining investor with a strong record of successful investment and value creation.
- Executive Chairman of Chalice Gold Mines Ltd and Chairman of Liontown Resources I td.
- Former Director of Strike Energy Ltd.



Brendan Bradley MANAGING DIRECTOR

- Geologist for 25+ years. •
- Extensive experience in exploration and development of epithermal gold deposits.
- Highly experienced in intrusive related nickelcopper-PGE deposits.
- Senior management at Perilya Ltd, Dominion Mining Ltd and Kingsgate Consol. Ltd.

Supported by an experienced technical team and board



Chris Torrey **CHIEF GEOLOGIST NSW**



Bryn Jones NON-EXECUTIVE DIRECTOR



Richard Hacker NON-EXECUTIVE DIRECTOR

- 35+ years experience.
- Extensive experience in epithermal gold and porphyry copper-gold exploration and development in the Lachlan Fold Belt and abroad.
- Former senior management with Golden Cross Resources Ltd, Silver City Minerals Ltd and Cyprus Minerals Corp.
- Industrial Chemist with extensive experience in the uranium industry.
- Experienced in the technical evaluation, construction and operation of projects in various commodities.
- Technical Director of Boss Resources Ltd. Director of Salt Lake Potash Ltd and MD of PhosEnergy Ltd.
- Chartered Accountant (ICAA) and Chartered Secretary
 - 20+ years corporate and commercial experience in the energy and resources sector.
 - Executive for Liontown Resources Ltd & • Chalice Gold Mines Ltd.



Lachlan Fold Belt Gold, Copper-Gold Projects

NEW SOUTH WALES

Basin Creek & Junee Projects

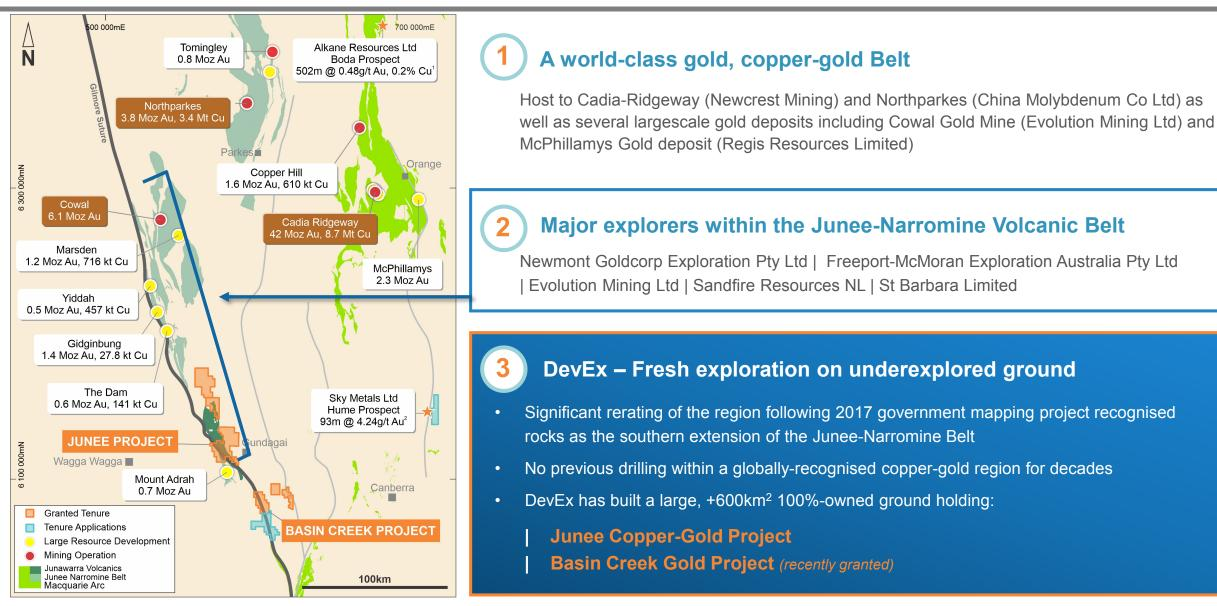
SYDNEY

Large scale gold and copper-gold potential, tightly held by major miners

Rapidly advancing drill targets

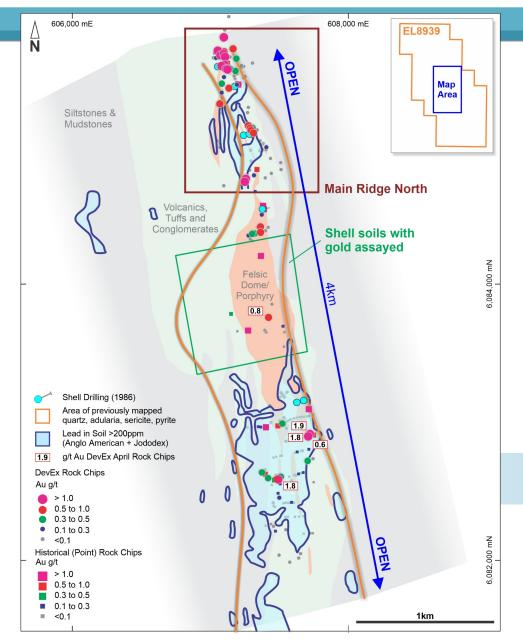
Lachlan Fold Belt Region:

DevEx has built a sizeable portfolio amongst mining majors



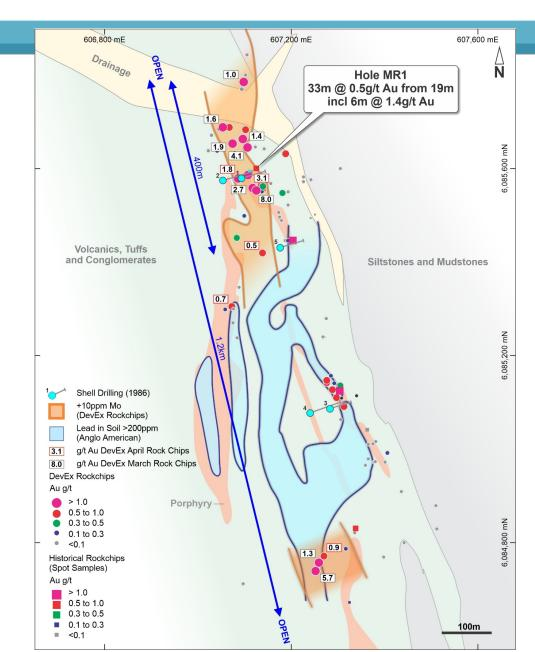
See ASX : DEV Announcement 5th March 2019 and 11th September 2019. See Slide 23 for References.

Basin Creek Project: Gold system defined over +4km strike length



- Current exploration activities focused on Main Ridge Gold Prospect, within the Basin Creek Project.
- Extensive gold system defined at surface over **+4km** strike with recent rock chips up to **8.0g/t gold**.
- Close association of gold with previous lead-in-soil geochemistry together with widespread silica, sericite, clay and potassic (adularia) alteration.
- Extensive mineralisation and alteration is indicative of a epithermal or high level porphyry gold system.
- No drilling for decades.

Main Ridge (North) Prospect: Defining high priority drill targets



- Significant cluster of >1g/t gold in rock chips over several hundred metres in northern Main Ridge Prospect.
- Anomalous gold in rock chips with a close association with other pathfinder metals including lead and molybdenum (Mo).
- Drilling by Shell (1986) intersected significant gold mineralisation within silicified porphyry including - 33m @ 0.5g/t gold from 19 metres – this intercept is open in all directions.
- DevEx progressing surface soil geochemistry and additional field work to define shallow gold targets for drilling.
- Continuing the review of other historical base metal prospects within the licence.

Junee Copper-Gold Project: 60Km NE of Basin Creek Project, NSW





Major explorers within the Junee-Narromine Volcanic Belt

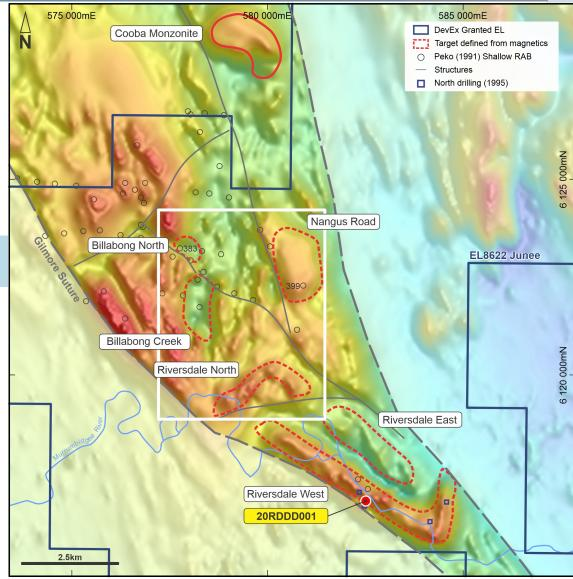
Newmont Goldcorp Exploration Pty Ltd | Freeport-McMoran Exploration Australia Pty Ltd | Evolution Mining Ltd | Sandfire Resources NL | St Barbara Limited

Junee Project: Underexplored with no exploration drilling for +25 years

- 2017: Re-rating with Government mapping identifying porphyry monzonite intrusions contemporaneous with the Cu-Au bearing Northparkes and Cadia Ridgeway porphyry intrusions.
- +20km of prospective strike.
- **2020:** DevEx's maiden exploration has identified several porphyry Cu-Au targets.

DRILL READY TARGETS:

- **Riversdale North:** coincident IP anomaly underlying oxidised copper mineralisation and porphyry type alteration.
- **Billabong Creek:** distinctive magnetic low with associated IP anomaly and broad scale alteration.
- Nangus Road: prospective corridor south of Cooba Monzonite with close magnetic similarities. New Frontiers Cooperative Drilling Grant awarded by NSW Government to drill Nangus Road target.



See ASX : DEV Announcement 3rd March 2020.

Junee Project: Exploration ramps up in 2020

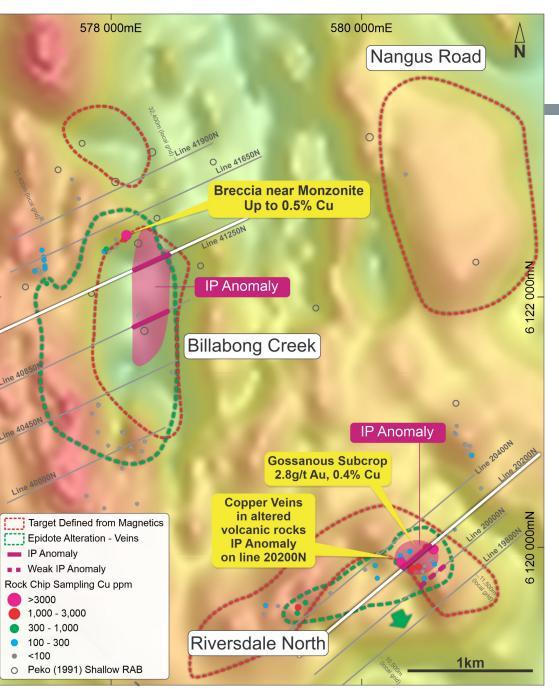
Riversdale North Prospect

- 2019 assays and mapping identified oxidised copper associated with epidote veins and alteration, including a gold + base metal gossan assaying 2.81g/t Au, 0.4% Cu and 1.3% Pb.
- **2020** a new, chargeability Induced Polarisation (IP) anomaly identified directly beneath this area.

Billabong Creek Prospect

- 2019 Mapping identified small occurrences of oxidised chalcopyrite (copper sulphide)-bearing breccia (rock chips ranging from 0.2% to 0.5% copper) immediately to NW and adjacent to a small quartz monzonite and diorite porphyry rocks.
- **2020** A large **800m long chargeability IP anomaly** identified on the eastern side of the magnetic/gravity low.

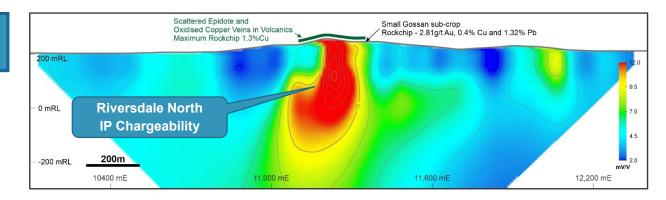
See ASX : DEV Announcement 3rd March 2020.



Underlying image of Region RTP Magnetics

Riversdale North Prospect

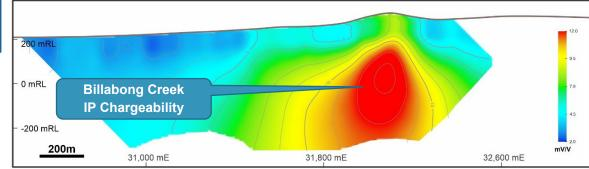
 Coincident IP chargeability anomaly near surface and directly beneath surface occurrences of scattered oxidised copper and gold mineralisation amongst porphyry type alteration.

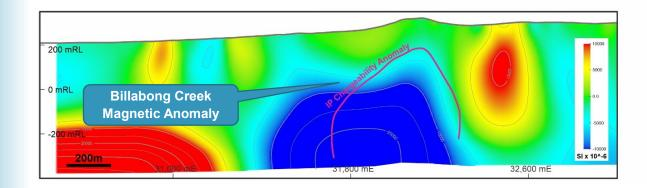


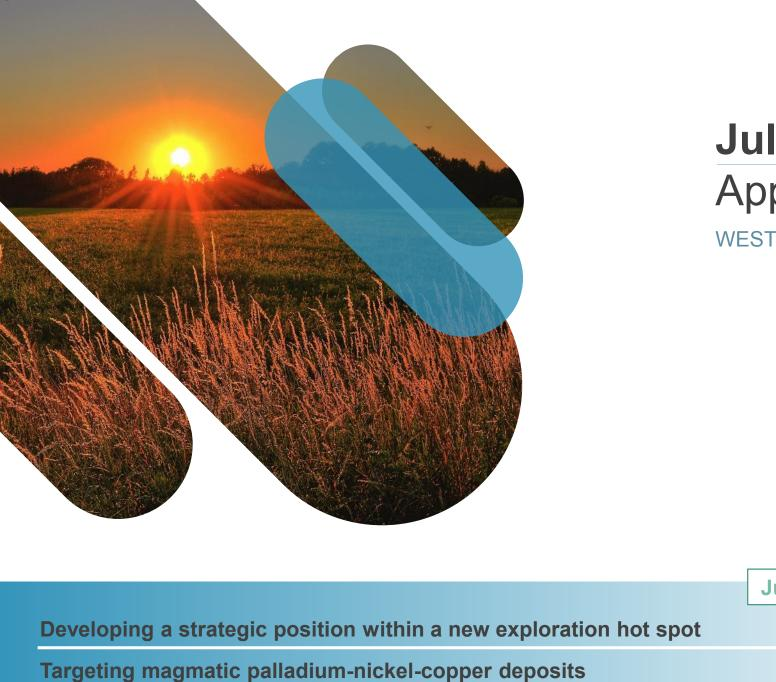
Billabong Creek Prospect

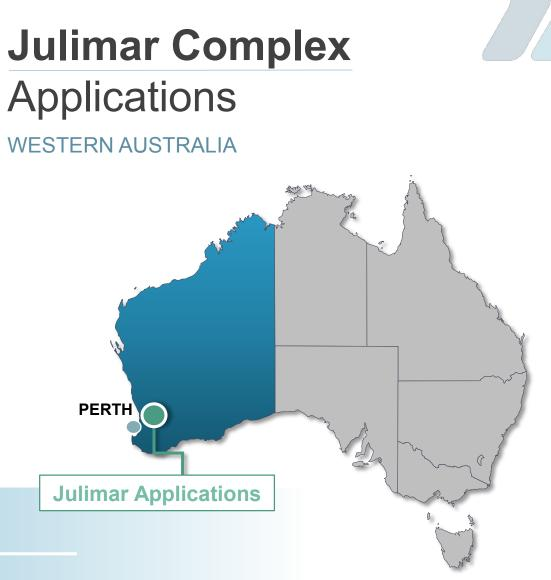
• 800m long IP chargeability anomaly shows close association with coincident magnetic low, which is flanked by silica-magnetite-haematite altered rocks.

Geophysics upgrades priority targets – planning now underway to drill test these targets

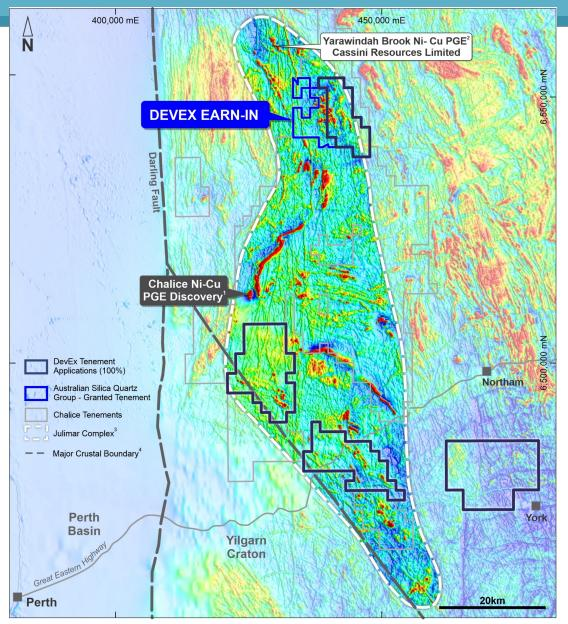








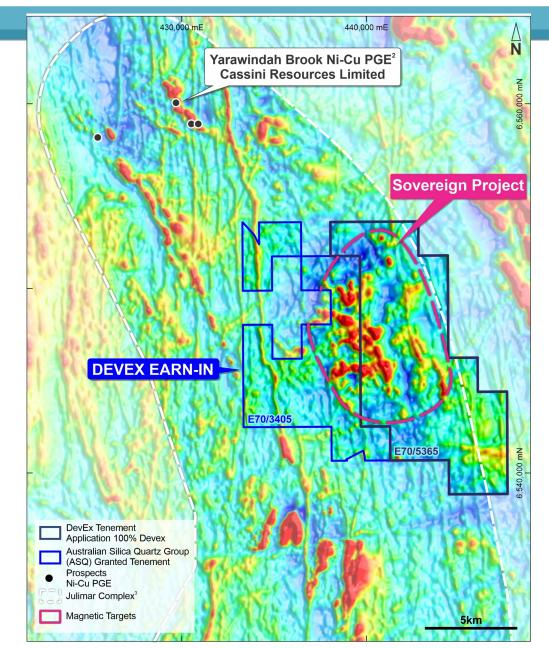
Julimar Complex: New ground in a new nickel-copper-PGE region



- Recent high-grade palladium and associated nickelcopper-platinum group elements (Ni-Cu-PGE) discovery by Chalice Gold Mines Limited (ASX:CHN) has kicked off an exploration boom in the region.
- DevEx has secured a strategic +620km² position:
 - Exploration Licence Applications (100% DEV) overlying several magnetic targets considered prospective for magmatic Ni-Cu-PGE.
 - 2. New Earn-In Agreement with Australian Silica Quartz Group Ltd (ASQ), to earn 50% in the mineral and metal rights (excluding bauxite) on the ASQ tenement.
- Underexplored: The Julimar Complex has seen minimal exploration for magmatic Ni-Cu-PGE mineralisation in the past.

See DEV ASX: 20th April 2020 and 1st June 2020. See Slide 23 for References.

Sovereign Project : Field exploration begins in June 2020



- New Earn-In-Agreement secures the Sovereign magnetic anomaly, which extends over both the ASQ Tenement and DevEx's neighbouring Application.
- The Sovereign Project is located between the Chalice discovery and Yarawindah Brook Ni-Cu-PGE Project (Cassini Resources; ASX: CZI).
- Regional state geology map interprets the Sovereign magnetic anomaly as part of a mafic-ultramafic igneous complex similar to rocks hosting Chalice's new discovery.
- Existing land access and exploration agreements **allow DevEx to commence immediate exploration** over the ASQ Tenement.
- Field mapping, surface geochemistry and additional geophysics to commence this month.
- Designed to fast track drill target definition.

2020+ Forward Plan...



Junee Copper-Gold Project

- Following the highly encouraging IP survey results, planning is underway for Reverse Circulation and Diamond Drilling at Riverside North, Nangus Road and Billabong Creek Prospects
- Indicative drill programme of 6 holes to test targets

Basin Creek Gold Project

- **New gold opportunity** with tenement granted in February 2020
- 4km surface gold system identified at Main Ridge Prospect
- Completion of surface soil geochemistry expected by June 2020
- **Drilling prioritised** towards surface gold hot spots within the 4km system
- Indicative drill programme of 10-14 RC holes planned once soil geochemistry is received and collated

Julimar Complex Applications

- On-ground exploration to commence at Sovereign Project this month
- Review of data underway to define priority areas for future field exploration
- Progress Applications to grant and advance Land Access over coming months
- Objective to generate drill targets in Q4 2020

Next Steps: Planned timeline to drill

2020	Jun	Jul	Aug	Sept	Oct	Nov	Dec	2021
Julimar Complex, WA								
Review of previous bauxite drilling								
 Field mapping and surface geochemistry on western side of Sovereign Project 								
Ground geophysics (magnetics and electromagnetics)								
Prioritsation of targets within Applications								
Granting of Application and achieving access to explore								
Progress Land Access Agreements within Applications								
Drilling Programme		RC and AC Drilling						
Basin Creek Project, NSW								
Ground geophysics and surface geochemistry								
Surface soil geochemistry								
Drilling Programme			RC and	l Diamor	d Drilling			
Junee Project, NSW								
Drilling Programme			RC and	d Diamoı	nd Drilling			

18





Г	

Contact Details Level 2, 1292 Hay Street West Perth WA 6005, Australia

+61 8 9322 3990 +61 8 9322 5800

info@devexresources.com.au www.devexresources.com.au



https://twitter.com/DevExResources https://www.linkedin.com/company/devex-resources/



Investor Relations

Read Corporate Nicholas Read +61 8 9388 1474 nicholas@readcorporate.com.au



Appendix Other Projects



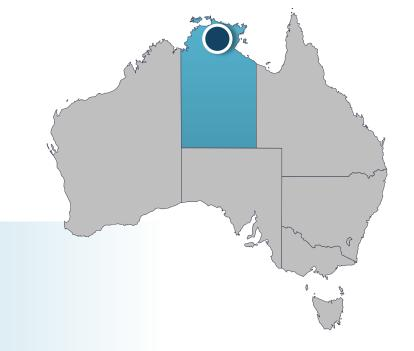


High-grade uranium-copper-gold opportunity in a proven Uranium system

One of few ASX companies drilling for high-grade uranium

West Arnhem Nabarlek

Uranium, Copper-Gold Project NORTHERN TERRITORY



Exploring in Australia's high grade uranium province

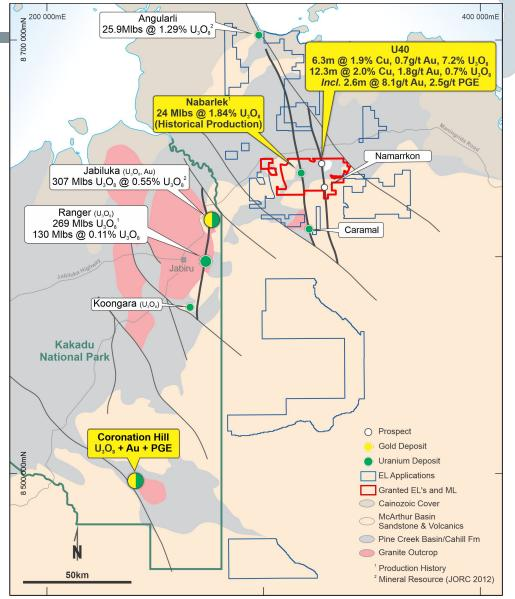
The Alligator Rivers Uranium Province (ARUP)

- ⁺500 Million Pounds U₃O₈ endowment (mined and current Resources)
- Comparable to the Athabasca Basin, Saskatchewan (+1.2Blb U₃O₈)
- Significant potential exists for Gold-PGE Copper deposits

DevEx's Tenure

- DevEx holds a dominant ground position of *5000km²
- Centered on the historical high grade Nabarlek Uranium Mine Australia's highest grade uranium mine 24 MIbs @ 1.84% U₃O₈¹
- Agreements with Traditional Owners already in place (1 mineral lease and 3 granted exploration licences)

New drilling intersects uranium mineralisation beneath the historical Nabarlek Open Pit and at U40 opening up new discovery opportunities



Additional References

Basin Creek & Junee Projects – Slide 7 and 10:

1: Alkane Resource Ltd ASX Announcement 9th September 2019.

2: Sky Metals Ltd ASX Announcement 10th February 2020.

3: GSNSW East Riverina Mapping Project - Some Highlights and Implications, Eastlake and Trigg.

Julimar Complex - Slide 15 and 16:

1: Chalice Gold Mines Limited (ASX:CHN) ASX announcement "High-Grade Ni-Cu-Pd Sulphide Intersected at Julimar" on 23rd March 2020 and "High-grade Ni-Cu-PGEs confirmed in discovery zone at Julimar" on 25th May 2020.

2: Cassini Resources Limited (ASX:CZI) ASX announcement "Drilling Commencing at Yarrawindah Ni-Cu-PGE Project" on 28th May 2020.

3: Harrison (1984) The mineral potential of layered igneous complexes within the Western Gneiss Terrain. In: Professional papers for 1984 of the Geol Surv of W.A. 19. Gov Printing Office, Perth, pp 37–54.

4: Korsch, R.J., Doublier, M.P., 2015. Major Crustal Boundaries of Australia [Digital Dataset]. Geoscience Australia, Commonwealth of Australia, Canberra.

5: 1:500,000 State interpreted bedrock geology of Western Australia, 2016 - based on material obtained from the Department

of Mines, Industry Regulation and Safety - https://catalogue.data.wa.gov.au/dataset/1-500-000-state-interpreted-bedrockgeology-dmirs-016 and is subject to the Creative Commons Attribution Non-Commercial 4.0 International Public License.